

Situated directly off the A41 dual carriageway.

Excellent road connectivity to Junction 20 of the M25 and Aylesbury.

4 miles east of Aylesbury town centre. It also lies between the market towns of Tring and Wendover.

Accessed off College Road North which provides direct access onto the A41 which connects to London and the M25 to the east and Bicester and the M40 to the west through Aylesbury.

Planning Use

E (g)(iii) (formerly B1c), B2 and B8 (industrial and warehouse) uses.

Terms

Available on a leasehold basis.

Green Credentials



Chancerygate employ the latest environmentally friendly technologies to reduce the costs of occupation. The scheme will ensure a minimum 12% reduction in annual CO2 emissions over 2013 Building Regulations. As a result, occupation costs to the end user will be reduced.

The green initiatives will include:

- Low air permeability design
- Photovoltaic panels on units 1, 2 $\&\,3$
- Electric vehicle charging points to every unit
- 15% warehouse roof lights increasing natural lighting
- High performance insulated cladding and roof materials
- BREEAM 'Very Good'
- EPC A rating (Units 1-3) & EPC B rating (Units 4-16)
- Secure cycle parking





All areas are on a GEA (Gross External Area) sq ft basis.

Unit	Ground Floor	First Floor	Total
1	LET		43,573
2	LET		35,831
4	4,611	1,573	6,184
5	4,256	1,455	5,711
6	4,253	1,454	5,707
7	4,861	1,459	6,320
8	4,574	1,377	5,951
9	4,047	1,212	5,259
10	UNDER O	FFER	4,759
11	3,546	1,212	4,758
12	4,612	1,578	6,190
13	8,040	1,780	9,820
14	8,009	1,942	9,951
15	5,007	1,455	6,462
16	UNDER O	FFER	8,636



Industrial and Warehouse Units 4-16

4,758 up to 26,233 sq ft (units 13-15 combined)

General Specification

Flexible industrial/warehouse units finished to a shell specification for occupiers to undertake their own fit out to suit their specific occupational needs.

































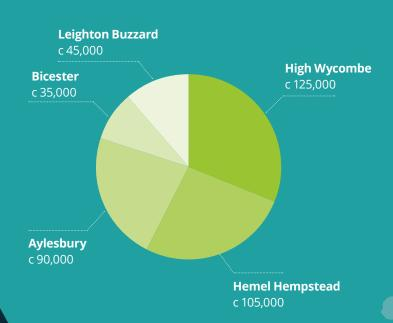


Travel Distances

M25 Junction 20	17 miles
Central London	42 miles
Birmingham	89 miles
Southampton	96 miles
Bristol	112 miles
Felixstowe	116 miles
Dover	122 miles
Cardiff	145 miles
Manchester	172 miles
Leeds	169 miles

Labour

Vantage 41, Aston Clinton is situated in the Aylesbury Vale district and within a 30 minute drive there is a population catchment of over 400,000 people in the following locations:







Planning

Planning granted for E(g)(iii) (formerly B1c), B2 and B8 (industrial and warehouse) uses



Prime Location

Situated off the A41 dual carriageway providing fast access to the M25, London, South East, M40 and the Midlands



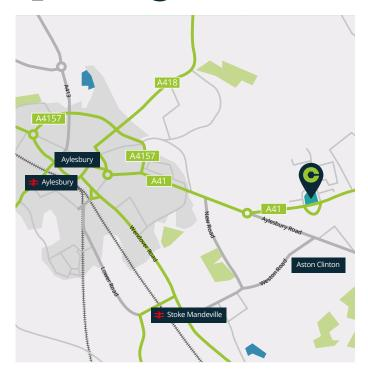
Labour

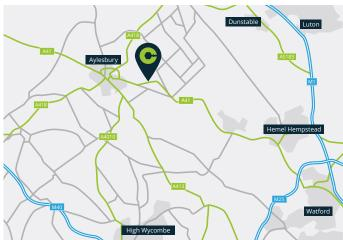
Growing town, large labour force available locally



Infrastructure

Fully serviced site with access, power and utilities in place





vantage41.co.uk

Travel Distances

Road (miles):

M25 (J20)	17 miles
M1 (J8)	17 miles
M40 (J8A)	18 miles
A1 (J1)	28 miles
Aylesbury	4 miles
Luton	18 miles
Watford	22 miles
Oxford	27 miles
Wembley	41 miles
Central London	42 miles

Rail:

Aylesbury Train Station	3.9 miles
Aylesbury Vale Parkway Train Station	6.4 miles

★ Airport:

Luton Airport	26 miles
Heathrow Airport	35 miles
Gatwick Airport	71 miles

Timber Yard Close
Aston Clinton
Aylesbury HP22 0AY
/// bulk.drives.taskbar

More information available through the joint marketing agents:



Katy Kenealy 07892 704393 katy.kenealy@ill.com

Annie Smith 07596 316648 annie.smith@jll.com

Melinda Cross 07748 267748 melinda.cross@jll.com



Clive Thompson 07733 122017 clive.thompson@brown-co.com

A development by:
Chancerygate

Matthew Connor 07968 918804 mconnor@chancerygate.com

Misrepresentation Act 1967. Every care has been taken in the preparation of these details, however any intending occupier should satisfy themselves of the correctness of each statement contained herein. They are expressly excluded from any contract. All measurements and distances are approximate. VAT may be applicable to rent/price quoted. September 2023.

23346.09/23